



REGIONALSPECIALISED METEOROLOGICALCENTRE-TROPICALCYCLONES, NEW DELHI TROPICAL CYCLONE ADVISORY

DEMS-RSMCSPECIAL TROPICAL CYCLONES NEW DELHI DATED 15.06.2023

FROM: RSMC -TROPICAL CYCLONES, NEW DELHI

TO: STORM WARNING CENTRE, NAYPYI TAW (MYANMAR) STORM WARNING CENTRE, BANGKOK (THAILAND) STORM WARNING CENTRE, COLOMBO (SRILANKA) STORM WARNING CENTRE, DHAKA (BANGLADESH) STORM WARNING CENTRE, KARACHI (PAKISTAN) METEOROLOGICAL OFFICE, MALE (MALDIVES) OMAN METEOROLOGICAL DEPARTMENT, MUSCAT (THROUGH RTH JEDDAH) YEMEN METEOROLOGICAL SERVICES, REPUBLIC OF YEMEN (THROUGH RTH JEDDAH) NATIONAL CENTRE FOR METEOROLOGY, UAE (THROUGH RTH JEDDAH) PRESIDENCY OF METEOROLOGY AND ENVIRONMENT, SAUDI ARABIA (THROUGH RTH JEDDAH) IRAN METEOROLOGICAL ORGANISATION, (THROUGH RTH JEDDAH) QATAR METEOROLOGICAL DEPARTMENT (THROUGH RTH JEDDAH)

TROPICAL CYCLONE ADVISORY NO. 71 FOR NORTH INDIAN OCEAN (THE BAY OF BENGAL AND ARABIAN SEA) VALID FOR NEXT 48 HOURS ISSUED AT 1200 UTC OF 15.06.2023 BASED ON 0900 UTC OF 15.06.2023

SUB: VERY SEVERE CYCLONIC STORM "BIPARJOY" (PRONOUNCED AS "BIPORJOY") OVER NORTHEAST ARABIAN SEA (CYCLONE WARNING FOR SAURASHTRA & KUTCH COASTS (RED MESSAGE)

THE VERY SEVERE CYCLONIC STORM "BIPARJOY" (PRONOUNCED AS "BIPORJOY") OVER NORTHEAST ARABIAN SEA MOVED EAST-NORTHEASTWARD WITH A SPEED OF 10 KMPH DURING PAST 6-HOURS AND LAY CENTERED AT 0900 UTC OF TODAY, THE 15TH JUNE, 2023 OVER THE SAME REGION NEAR LATITUDE 22.8°N AND LONGITUDE 67.6°E, ABOUT 110 KM WEST-SOUTHWEST OF JAKHAU PORT (GUJARAT), 160 KM WEST-NORTHWEST OF DEVBHUMI DWARKA (42731), 140 KM WEST-SOUTHWEST OF NALIYA (42631) AND 240 KM SOUTH-SOUTHEAST OF KARACHI (PAKISTAN, 41780).

IT IS VERY LIKELY TO MOVE NORTHEASTWARDS AND CROSS SAURASHTRA & KUTCH AND ADJOINING PAKISTAN COASTS BETWEEN MANDVI (GUJARAT, 42729) AND KARACHI (PAKISTAN, 41780) NEAR JAKHAU PORT (GUJARAT) AROUND 1500 UTC OF TODAY, THE 15TH JUNE AS A VERY SEVERE CYCLONIC STORM WITH MAXIMUM SUSTAINED WIND SPEED OF 115-125 KMPH GUSTING TO 140 KMPH. LANDFALL PROCESS WILL COMMENCE FROM 1200 UTC OF TODAY, THE 15TH JUNE AND CONTINUE TILL 1800 UTC.

FORECAST TRACK AND INTENSITY ARE GIVEN BELOW:

DATE/TIME (UTC)	POSITION (LAT. [°] N/ LONG. [°] E)	MAXIMUM SUSTAINED SURFACE WIND SPEED (KMPH)	CATEGORY OF CYCLONIC DISTURBANCE
15.06.23/0900	22.8/67.6	120-130 Gusting To 145	Very Severe Cyclonic Storm
15.06.23/1200	23.1/68.0	115-125 Gusting To 140	Very Severe Cyclonic Storm
15.06.23/1800	23.6/68.7	105-115 Gusting To 125	Severe Cyclonic Storm

15.06.23/0000	24.2/69.4	75-85 Gusting To 95	Cyclonic Storm
16.06.23/0600	24.7/70.2	50-60 Gusting To 70	Deep Depression
16.06.23/1800	25.6/71.5	35-45 Gusting To 55	Depression

AS PER INSAT 3D IMAGERY, INTENSITY OF THE SYSTEM IS T4.0/C.1.4.0. ASSOCIATED BROKEN LOW AND MEDIUM CLOUDS WITH EMBEDDED INTENSE TO VERY INTENSE CONVECTION LAY OVER NORTH ARABIAN SEA BETWEEN LATITUDE 20.0°N & 24.0°N AND LONGITUDE 63.0°E & 69°E AND WEAK TO MODERATE CONVECTION LAY OVER SOUTHEAST PAKISTAN, GULF OF KUTCH AND ENTIRE GUJARAT STATE. MINIMUM CLOUD TOP TEMPERATURE IS MINUS 90°C. MICROWAVE IMAGERY AT 0844 UTC INDICATES, INTENSE CLOUD MASS IN THE SOUTHEAST SECTOR. WALL CLOUD REGION OF THE CYCLONE IS TOUCHING SAURASHTRA COAST.

ASSOCIATED MAXIMUM SUSTAINED WIND SPEED (MSW) IS 65 KNOTS GUSTING TO 75 KNOTS. THE ESTIMATED CENTRAL PRESSURE IS 977 HPA. SEA CONDITION IS LIKELY TO BE PHENOMENAL OVER NORTHEAST ARABIAN SEA AND ROUGH TO VERY ROUGH OVER ADJOINING EASTCENTRAL ARABIAN SEA.

AT 0900 UTC, NALIYA(42631) REPORTED MEAN SEA LEVEL PRESSURE (MSLP) OF 991.5 HPA, PRESSURE FALL DURING PAST 24 HOURS (P24) OF -5.5 HPA AND MAXIMUM SUSTAINED WIND SPEED (MSW) OF 160°/18KT. OKHA (42730) REPORTED MSLP OF 992.8 HPA, P24 OF -5.5 HPA AND MSW OF 160°/17KT.

STORM SURGE GUIDANCE:

STROM SURGE HEIGHT OF ABOUT 2-3 METER ABOVE THE ASTRONOMICAL TIDE IS LIKELY TO INUNDATE LOW LYING AREAS OF KACHCHH, DEVBHUMI DWARKA, PORBANDAR, JAMNAGAR AND MORBI DISTRICTS OF SUARASHTRA & KUTCH DURING THE TIME OF LANDFALL.

STROM SURGE HEIGHT OF ABOUT 1-2 METER ABOVE THE ASTRONOMICAL TIDE IS LIKELY TO INUNDATE LOW LYING AREAS OF COASTAL PAKISTAN NEAR LANDFALL POINT DURING THE TIME OF LANDFALL.

REMARKS:

SEA SURFACE TEMPERATURE IS AROUND 29-30°C OVER NORTHEAST ARABIAN SEA. OCEAN HEAT CONTENT IS 60-70KJ/CM² AND IS EXPECTED TO DECREASE GRADUALLY ALONG THE FORECAST TRACK BECOMING 30-40 KJ/CM² OFF SAURASHTRA & KUTCH COASTS. TOTAL PRECIPITABLE WATER IMAGERY INDICATES CONTINUED COLD AIR INCURSION INTO THE CORE OF SYSTEM. THE GRADIENT WIND ANALYSIS INDICATES THAT DURING PAST 24 HOURS, RADIUS OF GRADIENT WIND HAS INCREASED AND TEMPERATURE ANOMALY AT 300 HPA HAS DECREASED. FURTHER, AS THE SYSTEM MOVED VERY SLOWLY DURING PAST 12 HOURS, THE SURFACE AIR NEAR THE CORE COOLED DOWN, DUE TO UPWELLING IN THE SEA TO THE SOUTHEAST OF SYSTEM CENTRE. ALL THESE FEATURES ARE INDICATING VERY GRADUAL WEAKENING OF THE SYSTEM ALONG ITS PATH.


THE LOW LEVEL VORTICITY IS THE SAME AND IS AROUND 250X10⁻⁶S⁻¹ TO THE SOUTH OF THE SYSTEM CENTRE. LOW LEVEL CONVERGENCE IS SAME AND IS ABOUT 30X10⁻⁵S⁻¹ TO THE SOUTHWEST OF THE SYSTEM CENTRE AND UPPER LEVEL HAS INCREASED AND IS ABOUT 30X10⁻⁵ S⁻¹ TO THE SOUTH OF SYSTEM CENTRE. VERTICAL WIND SHEAR HAS SLIGHTLY DECREASED AND IS MODERATE TO HIGH (20-25 KNOTS) OVER THE SYSTEM AREA. THE RIDGE RUNS ALONG 21.5°N. THE DEEP LAYER MEAN WINDS, INDICATE A WESTERLY TROUGH ALONG 65.0E TO THE WEST OF SYSTEM CENTRE. THE SYSTEM IS TRACKING NORTHEASTWARDS UNDER THE INFLUENCE OF SOUTHWESTERLY WINDS PREVAILING TO THE NORTH OF THE RIDGE AND THE WESTERLY TROUGH.

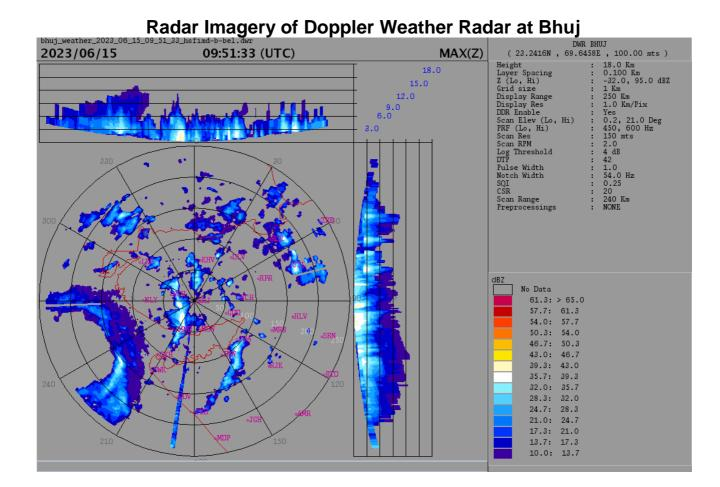
AS THE SYSTEM WILL APPROACH COAST, IT IS LIKELY TO EXPERIENCE LOWER OCEAN THERMAL ENERGY (40-50 KJ/CM²), DECREASE IN MIDDLE LEVEL HUMIDITY DUE TO DRY COLD AIR INTRUSION AND LAND INTERACTIONS.

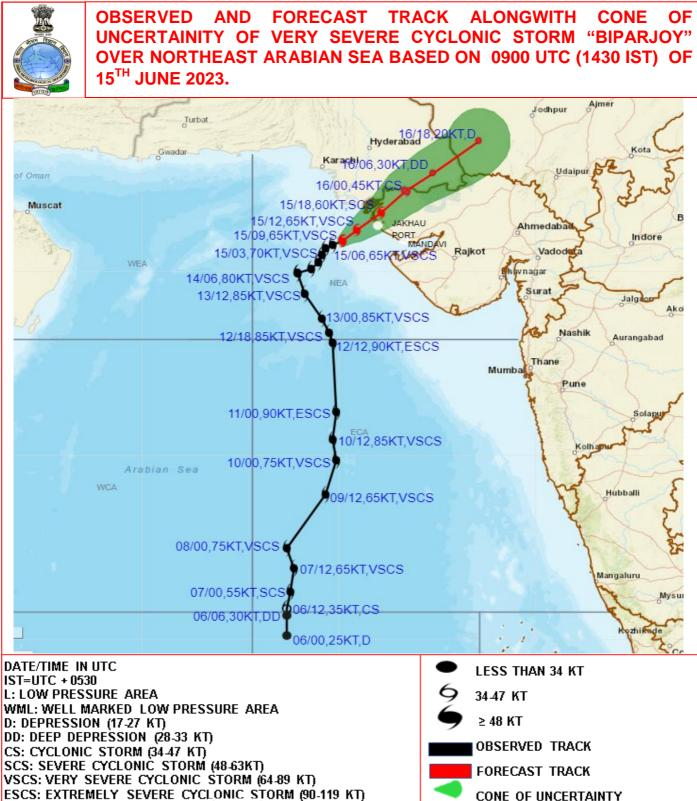
CONSIDERING ALL THE ABOVE, TC BIPARJOY IS VERY LIKELY TO MOVE NORTHEASTWARDS AND CROSS SAURASHTRA & KUTCH AND ADJOINING PAKISTAN COASTS BETWEEN MANDVI AND KARACHI NEAR JAKHAU PORT AROUND 1500 UTC OF TODAY, THE 15TH JUNE AS A VERY SEVERE CYCLONIC STORM WITH MAXIMUM SUSTAINED WIND SPEED OF 115-125 KMPH GUSTING TO 140 KMPH. LANDFALL PROCESS WILL COMMENCE FROM 1200 UTC OF TODAY, THE 15TH JUNE AND CONTINUE TILL 1800 UTC.

M. SHARMA SCIENTIST D RSMC NEW DELHI

Cloud distribution: (a) Isolated: <25%, Scattered:25-50%, Broken: 51-75%, Solid:>75%, Convection Intensity: (a) Weak: Cloud Top Temperature (CTT) >-25°C, (b) Moderate: CTT: - 25°C to -40°C, (c) Intense: CTT: - 41°C to -70°C and (d) Very Intense: : Less than -70°C PROBABILITY OF CYCLOGENESIS (FORMATION OF DEPRESSION):NIL: 0%, LOW: 1-33%, , MODERATE: 34-66% AND HIGH: 67-100% This is a guidance Bulletin for WMO/ESCAP Panel Member countries. Visit respective National websites for Country specific Bulletins







SuCS:	SUPER CYCL	ONIC STORM	(2 120 KT)

Forecast	DISTANCE(KM) AND DIRECTION FROM STATIONS				
Date and Time	NALIYA	JAKHAU PORT	DWARKA	KARACHI AIRPORT	
16.06.23/0600	210, NE	230, NE	280, NNE	310, E	

